103 S Buckeye St, Stafford, KS 67578

Sold Date: 8/1/2005, Public Record

AVM \$33,000 Last AVM Update: 4/28/2020

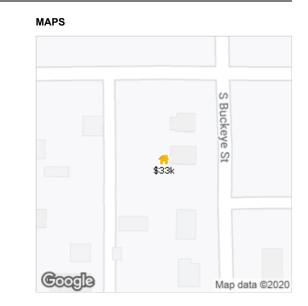
Basic Facts	AVM Est. Range: \$18,810 - \$47,190
2 Bedrooms 1 Bathroom	AVM Confidence:
Home Type: Single Family Residence	AVM Change - Last 1 Month: -\$24,000
Living Area: 944 sq ft	AVM Change - Last 12 Months: -42.1%
Est. Value / sq ft: \$35	Last Sold Price: \$1,150 on 8/1/2005

Owner: Abrego, Fredy Lisandro



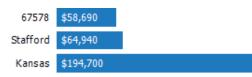
Homeowner Facts (from Public Records) Owner Name (Public): Abrego, Fredy Lisandro

Mailing Address: 103 S Western St Lakin KS 67860-9431



HOW THIS ZIP COMPARES Stafford, KS 67578

Median Estimated Home Value



12-Month Change in Median Estimated Home Value

67578	-0.4%
Stafford	0.3%
Kansas	-3.1%

Median Listing Sales Price

Home Facts

	Public Facts
Property Type	Single Family Residence
Property Subtype	Single Family
Bedrooms	2
Total Baths	1
Full Baths	1
Partial Baths	_
Living Area (sq ft)	944
Lot Size	-
Lot Dimensions	100 FF
Garage	Yes
Garage (spaces)	2
Year Built	1900
Total Rooms	4
Roofing	Composition Shingle
Heating	Floor/Wall
Foundation	Other
Construction	Frame
Exterior Walls	Wood
Number of Units	1
Number of Stories	1

Your Changes

sq ft

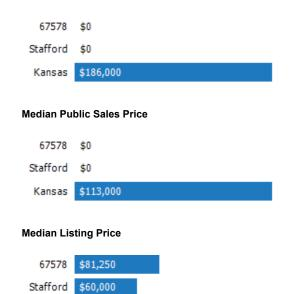
Interior Details (from Public Records)

Interior Walls: Plaster	Base Area Finished: 944 sq ft
Floor Cover: Carpet	Garage: 440 sq ft
Number of Plumbing Fixtures: 005	Porch Covered: 120 sq ft

Exterior Details (from Public Records)

Topography: Level grade	Neighborhood Code: 410
Lot Size - Frontage Feet: 100.0 sq ft	Water: Municipal
Lot Size - Depth Feet: 150.0 sq ft	Sewer: Municipal

Location Details (from Listing and Other Data Sources) No data available...



12-Month Change in Median Listing Price

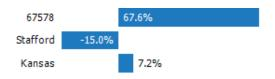
67578	190.2%
Stafford	9.1%
Kansas	8.5%

Median Days in RPR

Kansas \$189,900



12-Month Change in Median Days in RPR



SCHOOLS NEARBY

$Other \ Details \ ({\rm from \ Listing \ and \ Other \ Data \ Sources})$

Building Condition: Fair Building Quality: D Wood Deck: 96

Legal Description (from Public Records)

Parcel Number: 166-13-0-30-03-011.00-0 City/Municipality/Township: STAFFORD CITY Census Tract: 201854706.002115 Carrier Route: C001 Abbreviated Description: LOT:81,82 CITY/MUNI/TWP:STAFFORD CITY BAUMGARTNER'S ADDN, LOT 081 AND 82 MAP REF:MAP 166

Tax Info (from Public Records)

Assessment Year: 2019 Assessed Value - Land: \$130 Assessed Value - Improvements: \$319 Total Assessed Value: \$449 Assessor Market Value Year: 2019 Assessor Market Value - Land: \$1,130 Assessor Market Value - Improvements: \$2,770 Total Assessor Market Value: \$3,900 Tax Rate Code Area: 006

Disclaimer

All information is not guaranteed and should be independently verified. Any home valuation information has not been prepared, evaluated, or reviewed by a licensed professional appraiser, and should not be relied upon as an appraisal report of the market value of the subject property prepared by a licensed professional appraiser. Listing information is subject to exclusion by the listing broker, and may not include all of the listings available from a participating MLS.

Stafford Elementary School

Level: Elementary Type: Public Grades Served: PK, K-5

Stafford Middle/High School

Level: High Type: Public Grades Served: 6-12

St. John High School

Level: High Type: Public Grades Served: 7-12

St. John Elementary School

Level: Elementary Type: Public Grades Served: PK, K-6

Fairfield Schools

Level: Elementary, Middle, High Type: Public Grades Served: PK, K-12